

Huron River Report

The Newsletter of the Huron River Watershed Council

Spring 2006

| "Crossing" the Huron | р |
|--------------------------|-----|
| Preserving the Watershed | р ' |
| Spotlight on a Member | p · |

Natural Wonders

Rare plants and animals spotted in the 'shed

A flock of ducks dabbling along the water's edge. Brilliant leaves swirling down onto a quiet meadow in autumn. Deer nibbling on new spring grass. These are common natural encounters in the Huron River Watershed, readily accessible to anyone who has a little time to spend on a trail or in a canoe. However, with a little more time and a bit of knowledge about where to look - and what to look for - you might be fortunate enough to see some of the rarer plants and animals that recently have been spotted right here in your watershed, all of which serve as a testament to the high quality resources that HRWC is working constantly to protect.

AMERICAN BROOK LAMPREY

Adopt-A-Stream volunteer John Cramer photographed some interesting fish in Fleming Creek in 2003 and sent the photographs to HRWC for identification. We identified them as American brook lamprey

(Lampetra appendix), a non-parasitic native lamprey that lives in gravel or sand riffles in creeks, and in small to medium rivers with strong flow and clean water. This harmless lamprey should not be confused with invasive, parasitic sea lamprey (Petromyzon

marinus) that has had a disastrous effect on lake trout in the Great Lakes. While not threatened, these fish are rarely encountered due to their small size. Unlike other lampreys, the American brook lamprey may engage in communal spawning with 20 to 40 individuals in a single large nest; such a spawning event was likely in progress when these lampreys were encountered in Fleming Creek.

KENTUCKY COFFEE-TREE

The Kentucky coffee-tree (Gymnocladus dioicus) is an MNFI species of Special Concern – a category meaning that, while not listed as threatened or endangered

continued on page 4



American brook lamprey spawning in Fleming Creek. -photo: John Crame

What's Special About Davis Creek?

Spotlight on a northeastern creekshed



The beauty of Davis Creek.

-illustration: Watercolor by George DeAngeles

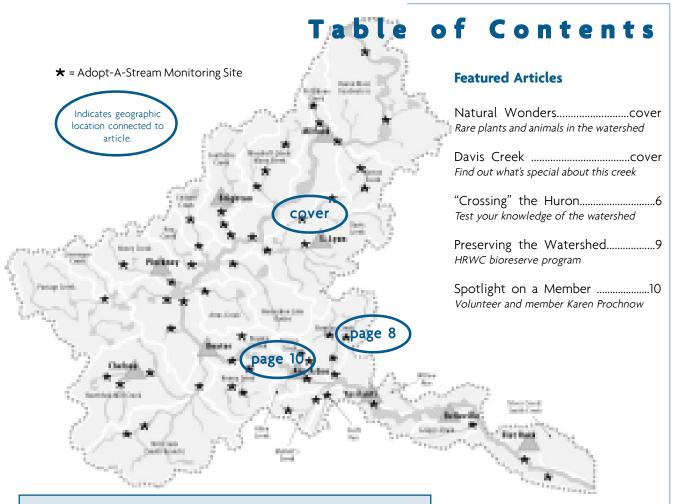
Davis Creek is one of the loveliest yet underappreciated tributaries of the Huron River. Draining an area of 68 square miles in southeast Livingston, southwest Oakland, and northeast Washtenaw counties, the Davis Creekshed is also one of the largest in the Huron River Watershed.

Although many parts of Davis are still pristine and lovely, this creek is experiencing the same pressures we see throughout the Huron River Watershed.

A RICH HISTORY

Many things distinguish Davis as a fascinating and important tributary watershed. Historic glacial movements made the area rich in gravel deposits; it was the site of the largest sand and gravel operation in the United States in the late 1920s. The removal of these gravel deposits created large lakes in the area through which the creek runs.

continued on page 3



2005/2006 EVENTS

Thursday, Mar. 23 - 5:30 pm

HRWC Executive Committee Meeting Hamburg Township Huron River

NEW Center, Ann Arbor Contact Laura (734) 769.5123 x 12

Saturday, April 1, Noon – 5 pm

Adopt-A-Stream Leadership Training

NEW Center

Call Joan at (734) 769-5123 x 11

Saturday, April 22, 9 am – 5 pm

Adopt-A-Stream River RoundUp

Entire Watershed

Call Joan at (734) 769-5123 x 11

Thursday, April 27 - 5:30 pm

HRWC Annual Meeting

Location TBD

Contact Laura (734) 769-5123 x 12

Saturday, April 29, 8 am - 5 pm

Hamburg Township Huron River Clean-Up Day

Contact Robert Demyanovich at rdemyano@hotmail.com, or visit www.hamburg.mi.us to find out how you can get involved.

Friday, May 5, 4–6 pm

Millers Creek Film Festival

Michigan Theater (Ann Arbor) See page 6 for more details Call Joan at (734) 769-5123 x 11

Sunday, May 7, Noon – 5 pm

Adopt-A-Stream ID Day

 ${\sf NEW\,Center}$

Call Joan at (734) 769-5123 x 11

More events and updates on the web at: www.hrwc.org

The NEW Center is located at 1100 N. Main Street in Ann Arbor Call (734) 769-5123 or visit the HRWC website for directions

Regular Features

Laura's "Stream" of Consciousness...5

Update from HRWC Executive Director

Know Your Board Representative....8

John Langs, Superior Township

Other News

HRWC Technology Committee.......11

Do you have the "Right Stuff?"

New Web Page Launch.....11

Thank You!..... back cover

What's Special About Davis Creek?

continued from cover

Some segments of Davis Creek contain healthy populations of endangered and threatened species of fish and mussels, such as the snuffbox and the wavey-rayed lamp mussel. The short stretch from Sandy Bottom Lake to the Huron River is designated a "Natural River Zone" by the state of Michigan (one of only three creeks so zoned in the Huron River Watershed). This ensures a 50 foot vegetative buffer and a 125 foot building setback be enforced in an attempt to keep a buffer between the water and human development.

Some areas of Davis Creek are slow-moving and deeper, while other areas move quickly with shallow riffles. Such variation in water velocity and depth provides habitat for a wide range of aquatic creatures with different living needs. The Davis Creek Report (The Quality of a Hidden Treasure, Martin & Dakin, 2003) found that two sites on Davis Creek were among the healthiest sites studied in the entire Huron River Watershed. This conclusion was based upon the high levels of insect diversity, especially sensitive insect families, whose presence indicate excellent stream conditions.

A TENUOUS FUTURE

Sadly, the same report also found signs that this diversity may be declining, along with the overall conditions of the creek. Yerkes Drain, which flows through the City of South Lyon and into Nichwagh Lake, has suffered from industrial pollution for decades, including a devastating oil spill in



The Davis Creek.watershed (dotted line) covers 68 square miles in three counties. —illustration: Gary Hochgraf



Don Rottiers, David Reichhardt and Carrie Turner measure the width and depth as part of a habitat assesment. —photo:HRWC

the 1970s from a metal fabricating plant. This spill left oil soaked into the soil along the drain. Today, this plant, as well as a wastewater treatment facility, has a state permit to discharge its wastewater into Yerkes Drain. Stormwater runoff from downtown South Lyon also drains into Yerkes, adding more pollution to the stream

People who live in these areas know the branches of the creek by a variety of names, due to the many drains created in the early 20th century to make the wetlands more conducive to farming (see map below).

Many of the lower branches of the stream network remain relatively undeveloped, but

the creek does run through areas that are developing at a rapid rate, such as South Lyon and Green Oak and Lyon townships.

As the percentage of urban land steadily rises, the increase in stormwater runoff and loss of open and natural lands have taken their

toll on Davis Creek. Silt and dirt are filling the stream bottom, suffocating life there. This muck originates largely from stormwater runoff that hasn't had a chance to be absorbed or filtered because of the amount of impervious surface and lack of plants and trees that result from rapid development. Certain areas have shown consistently high conductivity in the water, indicating the possible presence of toxic substances.

DAVIS CREEK STEWARDS NEEDED

Even people living far from the actual banks of the streams or lakes have an effect upon the quality of the creek, because all rain falling on this land eventually flows to the creek, carrying with it oil and pesticides from lawn care and various other pollutants.

Everyone living or working in the creekshed impacts its water quality. You can help protect Davis Creek. Here's how:

- Go to www.hrwc.org "individuals can help" to learn how your actions impact the Creek.
- Visit the Creek with the Adopt-A-Stream volunteer monitoring program.
- Learn more about the Creek by reading the Davis Creek Report at www.hrwc.org/lpublications.htm.
- Help your local community make thoughtful decisions about water quality during their planning and zoning processes.

— Amrita Vijayaraghavan

Huron River Report Spring 2006 Page 3

Natural Wonders

continued from cover

under the Endangered Species Act, their rarity or decline has been noted and protection is highly recommended to avoid the species becoming endangered in Michigan. While often planted as a street tree, the Kentucky coffee-tree is naturally found along stream corridors. The more moderate microclimate of stream corridors protects the coffee tree from budding too early in the spring, when there is still risk of frost that would damage the sensitive buds. Trees with similar sensitivity include sycamores and redbuds, among which the coffee tree is often found. The Kentucky coffee-tree produces large, fat seed pods that look similar to those of a locust tree. When mature, these pods fall from the tree into the nearby stream, which carries the pods and helps distribute the tree's seeds. In our watershed, the Kentucky coffee-tree can be found growing along the Huron River in the northern part of Hudson Mills Metropark. A nice specimen can also be found in U-M Nichols Arboretum in Ann Arbor!

AMERICAN BEAK GRASS

Associate Program Leader with the Botany arm of the Michigan Natural Features Inventory (MNFI), Ryan O'Connor, was impressed with the "very significant" finding of multiple populations of American Beak Grass along the lower Huron River. Three Metroparks host four of the six best populations in Michigan. American Beak Grass is found exclusively in floodplain forests where some light filters through gaps in the tree canopy. The plant's range

Flowering fruit on American beak grass. —photo: Ryan O'Connor, MNFI

extends as far north in Michigan as Tuscola and Ionia counties. According to MNFI, "Beak Grass (Diarrhena americana) is a statethreatened species found primarily in southern floodplain forests... Occurrences discovered and confirmed at several Metroparks in the Lower Huron River watershed are unusually large and make up four of the

top six populations in the state. Combined, they form a metapopulation stretching 10 miles (15-20 miles of meandering river floodplain) from Belleville to Flat Rock and comprise an estimated 75% of the state-wide population. This species can be recognized throughout the growing season but is most easily identified in August and September by its clumped, shiny leaves and characteristic inflated 'spikelets.'"

WHITE LADY-SLIPPER

Washtenaw County Naturalist Faye Stoner reports finding white lady-slipper orchids (*Cypripedium candidum*), another state-threatened species, at Washtenaw County's Park Lyndon North, on new acreage that was purchased and added to the park just in the last five years. Park staff discovered the plant while conducting an inventory on some newly-acquired wetland property.

More than 100 of the delicate, white-pouched flowers were in bloom in the area, a sensitive and high-quality wetland bordered by stateowned land. In Michigan, the white ladyslipper is found only in the south, and occurs primarily in prairie fens with groundwater inputs, commonly near lake and stream systems. The white lady-slipper can be identified by the short stature of the plant



A white lady slipper orchid in a Washtenaw County wetland. —photo: Janet Pernadino

(around 20 cm), an ivory-white flower pouch, which may be faintly streaked with purple veins, and lateral flower petals that are pale yellow-green and spirally twisted.

BEAVER

Last December, participants in the first county-led hike on Washtenaw County's newly purchased Stokes-Burns property (which borders the Huron River in Scio Township) learned from Stoner that they had a surprise awaiting them. Suzy Morse, one of the hikers, recounted her observations of beaver (Castor canadensis) activity. "We saw new and older stumps that clearly were left by beavers chewing down trees, with characteristic teeth chip marks." No beaver dams or lodges were seen in the area, so the hikers pondered where the beavers responsible for the chewing might live. In fact, some beavers live in burrows in stream banks with underwater entrances. If you want to see these amazing stumps, and perhaps catch a glimpse of a beaver, the park is located on the west side of Zeeb Road on the north side of the river.

BALD EAGLE

Last spring, several HRWC staff spotted a bald eagle (Haliaeetus leucocephalus) soaring over Argo Pond near our offices. In late November, Dea Armstrong, ornithologist with the City of Ann Arbor, had a breathtaking encounter with our national bird near Barton Pond. "I headed upstream a bit into Foster Nature area to get a better look at some ducks I had been looking at

continued on next page

Natural Wonders

continued from previous page



An original watershed resident, Castor canadensis. —photo: Illinois DNR

from the edge of Barton Pond," she explained. "As I approached the 'cove-like area' on the western/southernside of the river, I flushed a mature bald eagle with a very small bit of brown on its white tail. Moments later a second, completely white-tailed bird followed the other bird upstream towards

Foster Bridge. One bald eagle could be an Aha! moment in my book...two of them just blew me away!"

These rare sightings are only a sample of the natural bounty that makes the Huron River Watershed unique and precious. If you have encountered an interesting plant or animal in the watershed, we would love to hear about it! For more information about the special plants and animals of the Huron River Watershed and throughout Michigan, we encourage you to visit the Michigan Natural Features Inventory at www.msue.msu.edu/mnfi.

— Jo Latimore and Elizabeth Riggs

Laura's "Stream" of Consciousness

An update of HRWC projects

ROCK RIDGE PERMIT DENIED

Some good news to start the year off — The MDEQ denied the wastewater treatment permit application to discharge to the Huron River from a proposed 1600 home development in Superior Township. Rock Construction was proposing to build its own private wastewater treatment system that would add additional phosphorus to the Middle Huron (already under Clean Water Act TMDL regulations to reduce phosphorus) and use an unproven technology. The permit denial is good news for our TMDL efforts and for upholding the Clean Water Act.

IN THE NEWS AND IN YOUR MAILBOX

Last October you may have received a calendar from HRWC. We designed the calendar, mailed to 70,000 residents, with monthly tips so that peole could learn to help protect the river from the comfort of their own homes. You may also have seen our ads in local newspapers in December. HRWC produced and ran newspaper advertising on stormwater management and education.

ANN ARBOR MANUFACTURED FERTILIZER ORDINANCE

The City of Ann Arbor has passed a phosphorus reduction ordinance that

restricts the use of lawn fertilizers containing phosphorus. The ordinance is noteworthy for starting with the assumption that the soil does not require more phosphorus, and that the burden to show otherwise is up to the property owner through a soil test. An analysis of previous soil tests shows that 85% of the soils within the Ann Arbor area do not need additional phosphorous. Also, the City met with retailers, distributors, and applicators of fertilizers during development of the ordinance to improve the likelihood of the ordinance's effectiveness.

NEW FINDS IN THE HURON

In the past year we've found two sensitive insect species in streams where we weren't expecting them and haven't seen them in the past. The streams are Millers and Malletts Creeks, two highly urban streams that are considerably flashy and choked with sediment and pollutants. While these may be rogue critters rather than evidence of established populations, they are good signs that the focused protection and restoration efforts in these creeks can make a difference.

A NEW KIND OF DEVELOPMENT

Following up on a story from the Winter 2005 issue of the *Huron River Report*,

"Drinking Water: the Other Land Use Story," I outlined some of the steps we can take to mitigate the impact of sprawl on water quality. One important step is to encourage urban density where



Bald eagle. —photo: Steve Hillebrand, U.S. Fish and Wildlife

appropriate with new housing located within areas already served by sewers, schools, and roads. We're starting to see some innovative ideas throughout the watershed. In Ann Arbor, where space is at a premium, a proposed development is offering a bicycle and a pair of walking shoes with each unit -rather than a parking space. Many new downtown developments don't come with a parking space, and parking is at a premium. I'm also hearing more and more buzz (and demand) for a car-sharing program. It's not simply about buying an apartment or house, but about choosing a lifestyle. While it will not always be possible to walk or bike to your destination, providing incentives for doing so at least some of the time will help encourage walkable, bikeable communities that help preserve the watershed.

— Laura Rubin

"Crossing" the Huron

Test your knowledge of the watershed! (Answers will be provided in the next issue...)

ACROSS:

- 1. Kent, Brighton, Belleville, Ford
- 2. caddisfly's portable home
- 3. another word for scat
- 4. creates an impoundment: the Huron has 96
- 5. municipal sanitation system
- 6. maintain, protect, save
- 7. makes plants grow
- 8. a process that can clog creeks and the river (hint: dirt)
- 9. toxic blue-green _____ has been found in several ponds
- 10. two or more things joined together
- 11. riparian land owners can install one to protect the water
- 12. an expression of the negative or opposite
- 13. of a bird
- 14. helps a lawn, but hurts the river
- 15. for instance
- 16. signs of this water-loving mammal (hint: it's very busy!) were recently found in the central watershed
- 17. therefore
- 18. decaying vegetation depletes the water of this essential element
- 19. abbreviation for inch
- 20. dwarf lake ____ is a flower native to our state

- 21. the Huron River is 125 _____ long22. a beautiful way to keep water on-
- site
- 23. pull it, embrace it, don't spray it
- 24. test this before you fertilize
- 25. another word for part of a tributary or creek
- 26. the HRWC logo
- 27. wrap it and put in trash, not down the toilet
- 28. newlawn
- 29. a distinguishable class
- 30. a bird that hunts fish along the river (hint: it's not really bald)
- 31. frozen water
- 32. water-loving weasel
- 33. "the river dances along its banks"
- 34. to employ for a purpose; to put into action
- 35. A River s Through It
- 36. Swedish warship or cross-country ski trail
- 37. make less harsh, hostile, severe or painful
- 38. to watch, check or observe
- 39. personal home sanitation system
- 40. ____ weed: smallest flowering plant, found in ponds
- 41. out West, it's over water; here it's overland use
- 42. "drain _____" used in farm fields to reduce flooding

DOWN:

- bring it on a stream search to keep your stomach quiet
- 2. water analyst <u>for me</u>
- 3. phosphorus is banned in detergents, except this one
- 4. the HRWC board has 55 of these, representing 41 communities
- 5. to move through the water, sans boat
- 6. name for water that leaves a site and often carries pollutants
- 7. the terrestrial stage of some newts
- 8. find this insect along the water in winter, it's a good sign
- 9. stream or creek (the Huron has 370 miles of them)
- 10. snails, mollusk and turtles all have one
- 11. plants and animals that don't belong
- 12. ivy to avoid in the field

- 13. the Huron _____ Watershed is 908 square miles
- 14. a direct connection from street to river
- 15. one part of a watershed
- 16. to divide into sections reserved for different purposes
- 17. a law, a municipal regulation
- of or along the river, stream or lake
- 19. Milford is in this part of the watershed
- driveways, roads, rooftops, parking lots
- 21. acts like a sponge for the water-shed
- 22. if this is exposed along the creek, it's not a good sign
- 23. source of drinking water from an aquifer
- 24. "It's as clear as the ____ on your face."
- 25. one stage of a true bug's life
- 26. too much in the water causes sexual mutations in fish
- 27. transports water
- 29. of the water
- 30. French for "water"
- 31. The Huron River drains into this Great Lake
- 32. "____ Plan" communities in the watershed have one of these to help plan their future
- 37. you get this when it rains

The winner of a random drawing of all the correct entries received at our office by April 3, 2006, will receive the book "Confluence: A River, the Environment, Politics, & the Fate of All Humanity" by Nathaniel Tripp and a \$10 gift certificate donated by our friends at



nning Ctr

Westgate Shopping Ctr Jackson & Stadium I 94 Exit 172 Mon - Sat 9^{em} - 9^{em} Sundays 9^{em} - 6^{em}

Search and order on line at www.nicolasbooks.com

Mail your entry to: HRWC Attn: J. Wolf 1100 N. Main Street Ann Arbor, MI 48104

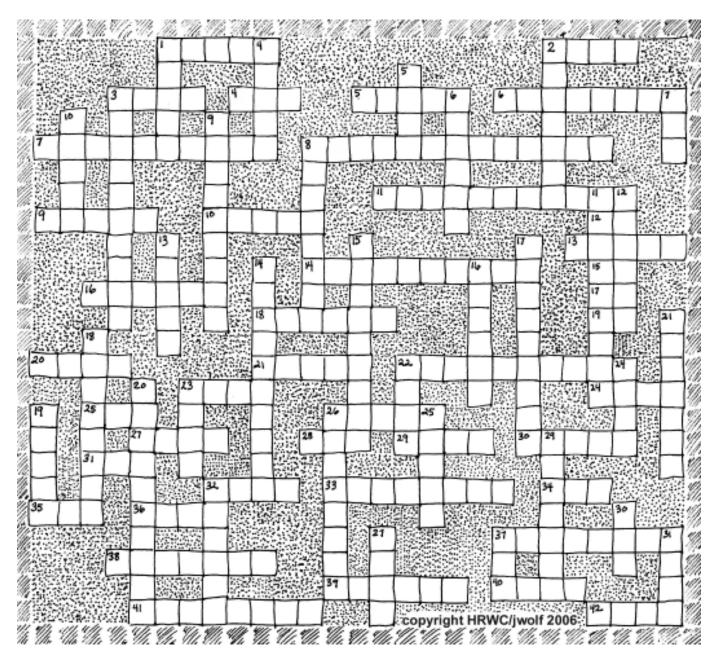


Millers Creek Film Festival

May 5th 4:00 pm-6:00 pm Michigan Theater, Ann Arbor

Come see a gala screening of films about our connection to the smallest and most dramatic creek in the Huron River system. Look for details at www.hrwc.org/film festival or contact Joan at martin@hrwc.org or (734) 769-5123 x 11.

"Crossing" the Huron



Finish the puzzle? Enter the prize contest! See the detail on page 6...

Join the River RoundUp on April 22

Save the date! Deadline to register is April 11th

"When people gather for the River RoundUp, a wonderful warm enthusiasm fills the room. It is even better when they return, excited to share what they discovered in the creek."

- Joan Martin HRWC Adopt-A-Stream Program Director

Details at www.hrwc.org or email jmartin@hrwc.org.



Paul Tockstein, Ed McCarter, and John and Tui Minderhout collect aquatic invertebrates on the Huron River at Flat Rock.—photo: Marc Akemann

Know Your Board Representative

John Langs, Charter Township of Superior

John Langs is back. John was a member of HRWC and was on the Executive Committee from 1992-99. He has recently been reappointed by Superior Township as their representative to the Council. He currently serves on the Township Board and on Superior's Wetlands Board. Among other volunteer work, he helps with the United Way, Red Cross, Special Olympics and Rudolph Steiner School.

Since moving to Ann Arbor after graduating from Kalamazoo College in 1993, John's highly varied career has included working as a legal assistant, doing telecommunications work, helping in congressional and senate campaigns, and overseeing media planning and research in markets across the United States. Now he has a construction company which develops and

manages various multi-family, highway commercial, retail and industrial developments in Washtenaw County.

John and his family live in a lovely home on an island in the Huron River where the Watershed Council was privileged to hold our "Art on the River" event last year. He says he has always loved nature and the outdoors, and he has passed that love on to his 14 yr-old son who is a

volunteer with HRWC. One can understand John's interest in the river and water quality when you read about his hobbies. They include fishing, sailing, water polo, and scuba diving.



If you have comments, suggestions, or questions about HRWC's work or if you would like to become more involved, call John at (734) 487-7007 or call the Watershed Council at (734) 769-5123.

— Eunice Burns

HRWC BOARD OF DIRECTORS

CITY OF ANN ARBOR

Shirley Axon

Dick Norton

Eunice Burns (Exec. Comm.)

Craig Hupy

Joan Lowenstein

Sumedh Bahl (alternate)
John Hieftje (alternate)

ANN ARBOR TOWNSHIP

Diane O'Connell

VILLAGE OF BARTON HILLS

James Wilkes

CITY OF BELLEVILLE
Steven Walters

CITY OF BRIGHTON

Vacant

BRIGHTON TOWNSHIP

Mike Slaton

BROWNSTOWN TOWNSHIP

Leonard Mannausa

CITY OF CHELSEA

Brad Roberts

COMMERCE TOWNSHIP

Tom Zoner

DEXTER TOWNSHIP

Kathryn Bowring

VILLAGE OF DEXTER

Paul Cousins (Chair)

CITY OF FLAT ROCK

Ricky Tefend

GENOA TOWNSHIP

Kelly Van Marter Paul Edwards (alternate)

GREEN OAK TOWNSHIP

Fred Hanert

HAMBURG TOWNSHIP

Julie Metty-Bennett

HURON TOWNSHIP

Deeda Stanczak Robert Stanczak (alternate)

LIVINGSTON COUNTY

Jill Thacher (Vice-Chair)

VILLAGE OF MILFORD

Vacant

MILFORD TOWNSHIP

Mary Bajcz

NORTHFIELD TOWNSHIP

Sue Shink

OAKLAND COUNTY

Lev Wood (Exec. Comm.)

VILLAGE OF PINCKNEY

Michael Powell

PITTSFIELD TOWNSHIP

Jan BenDor

SALEM TOWNSHIP

Debbie Lee (alternate)

SCIO TOWNSHIP

Jean King

Gerry Kangas (alternate)

VILLAGE OF SOUTH

ROCKWOOD

Vacant

SPRINGFIELD TOWNSHIP

Vacant

SUPERIOR TOWNSHIP

John Langs

SYLVAN TOWNSHIP

Vacant

VAN BUREN TOWNSHIP

Dan Swallow

WALLED LAKE

Lisa McGill

Loyd Cureton (alternate)

WASHTENAW COUNTY

Janis Bobrin (Exec. Comm.) Evan Pratt (Treasurer)

Ellen Scavia (alternate)

WAYNE COUNTY

Kurt Heise

WEBSTER TOWNSHIP

Eric Petrovskis (Exec. Comm.)

W. BLOOMFIELD TOWNSHIP

Gene Farber

WHITE LAKE TOWNSHIP

Mike McAdams

CITY OF WIXOM

Michael Howell

VILLAGE OF WOLVERINE LAKE

James L. Donahue

CITY OF YPSILANTI

Edward Kluitenberg John McMillan

YPSILANTI TOWNSHIP

Bob Neely (Exec. Comm.) Jason Bibby

HRWC STAFF

Jo Latimore

Watershed Ecologist ¡latimore@hrwc.org

Joan Martin

Adopt-A-Stream Director jmartin@hrwc.org

Suzy Morse

Planning Workshops Coordinator suzymo@earthlink.net

Ellen Offen

Director of Development eoffen@hrwc.org

Kris Olsson

Watershed Ecologist kolsson@hrwc.org

Cvnthia Radcliffe

Webmaster

webmaster@hrwc.org

Chris Riggs

Watershed Planner cmriggs@hrwc.org

Elizabeth Riggs

Watershed Planner eriggs@hrwc.org

Laura Rubin

Executive Director lrubin@hrwc.org

Debi Weiker

Watershed Program Associate dweiker@hrwc.org

Jennifer Wolf

Marketing Director jwolf@hrwc.org

Susan Woolev

Office Manager swooley@hrwc.org

Preserving the Watershed

HRWC's bioreserve program continues

Through the generous support of the Americana Fund and the James A. & Faith Knight Foundation, HRWC will now be able to continue work on its "bioreserve program." In the next year and a half, HRWC will enhance an existing map of the natural areas in the Huron River Watershed (see "What's Left Out There?," Huron River Report, Winter 2004), develop a "rapid ecological assessment" method for on-the-ground field inventories of those areas, and lay the groundwork for developing protection strategies for the highest priority sites.

ENHANCING THE NATURAL AREAS MAP

The current map shows the locations of nearly 1,700 natural areas in the watershed, totaling 237,000 acres. These woodlands, wetlands, and other open areas, delineated by staff using digital aerial photographs, harbor a variety of interesting and rare plants and animals (see

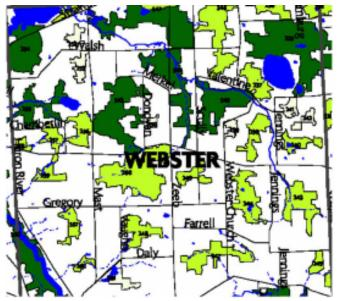
"Natural Wonders", cover page), as well as provide a wealth of services, such as recreation, filtration of stormwater runoff, and flood control. The map ranks the areas based on seven ecological criteria: size, presence of wetlands, presence of water, groundwater recharge, geological and topographical diversity of the site, and potential presence of rare remnant ecosystems such as lakeplain prairie. The map is available on the web at: www.hrwc.org/lpublications.htm under "land use programs."

With the new funding, HRWC car expand the initial seven criteria to include criteria suc as presence of critical wildlife habitat, level of fragmentation of natural areas, and restoration potent

FIELD-TESTING NATURAL AREAS

Once the compute modeling is complete, HRWC will create a rapid

ecological assessment method. Traditional field assessments of natural areas involve professional naturalists from various disciplines (botany, entomology, herpetology, etc.) performing extensive ecological measurements that can take up to two weeks per site. The time and expense for these inventories will not allow such a thorough investigation of all 1,700 sites over the entire watershed. The rapid assessment method will provide an alternative screening tool for volunteers, land conservancies, and local government conservation programs to further assess the ecological importance of a natural area.



Webster Township has a wealth of natural areas. The darker the shade, the more highly ranked the natural area.—map: HRWC

PROTECTING THE NATURAL AREAS

Once the assessment method is field-tested and ready for use by conservation programs, HRWC will convene a stakeholders meeting to discuss a strategy for employing the rapid assessment in local government conservation programs like the Ann Arbor area's Greenbelt program. The meeting will also examine how state, regional and local natural areas programs like the Huron-Clinton Metropolitan Authority, the County Parks, and land trusts can use the assessment.

HRWC will also pursue permanent protection strategies for these high quality lands, including: working with land conservancies or landowners for easements or purchase, working with local governments on ordinances that protect natural areas, and encouraging land use planning that guides new growth to already-urban areas, thus leaving natural areas open.

VOLUNTEER AND TRAINING OPPORTUNITIES

HRWC invites those interested in learning about field ecology and getting outside this summer and fall to help create and test the method and begin inventorying natural areas. If you are interested in learning a new skill, helping preserve natural areas, or just getting outside and enjoying the watershed's woods and wetlands, contact Kris at kolsson@hrwc.org or (734) 769-5123.



This forested wetland at the Huron's headwaters received a high ranking. —photo:HRWC

— Kris Olsson

Spotlight on a Member: Karen Prochnow

Career in environmental consulting focuses on water quality studies

Karen Prochnow has been an active volunteer and member of HRWC since 2001. She is a life-long Ann Arbor resident who lives in the Allen Creekshed and grew up with a love of the river.

GROWING UP ON THE RIVER

Like most children, Karen loved to swim. As a young child, she went with her mother to the "beach" on the Huron River. Her older sister had been allowed to swim there, but by the late 1960s the beach was covered with broken glass and the water quality had deteriorated. Karen's mother decided that the Huron was no longer a safe place for her children to swim. Karen remembers being very disappointed and has memories of being upset that grown-ups didn't take care of the river.

Karen was always attracted to the Huron and its beauty. As she got older, she and her friends would often go to the river, promising their parents that they would stay out of the water, but somehow they would manage to "accidentally fall in" and return home drenched and muddy.

As a young teenager, she and her friends would take long canoe trips upstream to Delhi Park and back downstream to the Foster Bridge. She has fond memories of her dog escaping from their home, swimming upstream to catch up with them, and being dragged wet and smelly into the canoe to finish the trip. Another canoe

trip afforded her an eye-popping learning experience when she and friends stumbled upon the nude beach near Delhi at the old gravel pit.

As she got older, the river continued to play a part in Karen's social life. Like other teens, she enjoyed many uninterrupted parties by the river and midnight summer swims.

A CAREER IN WATER QUALITY

Karen's decision to become a biologist and study water quality at the University of Michigan's School of Public Health was influenced by her love and enjoyment of the Huron and her concern that during her lifetime it had become so degraded that it was no longer considered a safe place for children to play and swim.

After graduation, Karen worked at various environmental consulting firms, specializing in ecological risk assessment and environmental remediation. Her most memorable studies have tended to focus on water quality and remediation measures that allow aquatic systems to recover.

Karen's current job at ECT, an environmental consulting firm, allows her to learn more about regional water quality and how development affects our natural resources. She enjoys having a career that is constantly evolving and allows for lifelong learning.



Karen helps out at Winter Stonefly Day, 2005 —photo: Kathy Marx

INVOLVEMENT IN HRWC

Karen's career took her away from Ann Arbor for a few years. When she moved back in 2001, she wanted to get more involved with the community and meet people with similar interests. HRWC's Adopt-A-Stream program was a natural fit.

She enjoys the Adopt-A-Stream program because it brings together people who like being outdoors and working on a shared goal of monitoring water quality. Karen says, "I always learn something new and meet interesting people."

Karen would like to see more children participate in river monitoring activities because she thinks kids today should have more unstructured playtime outdoors. She believes that adults need to find ways to help kids forge a personal connection with nature so that as kids mature and are in decision making positions they remember that nature matters.

FAVORITE SPOT ON THE HURON

When Karen has some personal time and gets a chance to go canoeing, she enjoys the stretch from Hudson Mills to Delhi. She believes that the Huron is a resource that everyone can share, and having a river in our community allows us to feel connected to the beauty of nature.



Karen enjoys volunteering with the Adopt-A-Stream Program.
—photo: Kathy Marx

Ellen Offen

HRWC's New Web Page Design

Getting Ready to Launch a New Look

HRWC is excited to unveil our newly-styled web page this Spring. You'll find new search capabilities, special features, and a more user-friendly site map. Thanks to Cynthia Radcliffe and Mary Christianson for their work "bringing us into" to 21st century!



Techies Needed!

HRWC forming a Technology Committee



Technology means change, and this is true for the HRWC Local Area Network (LAN).

Our five-year old server is working adequately, but the experts tell us that it is coming to the end of its life. In addition we have received a wonderful donation of ArcGIS software that brings our GIS capabilities into the modern age and raises questions about data storage and backup.

In order to plan for the optimum configuration for our system, we are forming a Technology Committee to review our requirements and work with our paid consultant. We are looking for a volunteer who can help us learn about LAN's and RAIDS and all the other stuff we should know. We are also looking for someone with experience in arcGIS who would be willing to advise us from time to time. Call Susan Wooley at (734) 769-5123 x 18 or email swooley@hrwc.org if you would like to help.

The Huron River Watershed Council

The Huron River Watershed Council is a coalition of Huron Valley individuals, businesses and local governments established in 1965 under Michigan's Local River Management Act to inspire attitudes, behaviors, and economies that protect, rehabilitate, and sustain the Huron River system. The Watershed Council is a non-profit organization under section 501(c)(3) of the federal tax code.

If you enjoy this newsletter, please consider membership. Services of the Council include hands-on citizen education, technical assistance in policy development and direct river protection projects. You will find a membership form below. All contributions are tax deductible.

| Yes, I want to help the Huron River Watershed Council protect and restore the Huron River. Here are my 2006 member dues, mailed to: Huron River Watershed Council 1100 N. Main St. Ann Arbor, MI 48104 | | | | |
|---|--|---------------------------------|--------------------------------------|--|
| | | Blue Heron Mayfly Steward | \$50 Friend \$30 Supporting \$ Other | |
| Address | | City, State | Zip | |
| Phone | | Email | | |

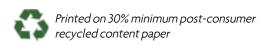
The Huron River Watershed Council 1100 N. Main St., Suite 210 Ann Arbor, MI 48104 (734) 769-5123

www.hrwc.org

NONPROFIT U.S. POSTAGE PAID Ann Arbor, MI Permit #435

Please examine your mailing label for your HRWC membership expiration date and use that as a reminder to renew. If there is no date, then you may not be a current member of the Watershed Council. Please consider HRWC membership. We need your support. Thanks.

The Huron River Watershed Council receives contributions via payroll deduction through EARTH SHARE of Michigan.





Thanks to Our Supporters!

Protecting the Huron is a big job and we would be lost without the donations of time, talents, and resources from our dedicated volunteers and supporters. We extend Special Thanks to:

Noemi Barabas, Dave Brooks and John

Lillie for gathering gear and spending a Sunday giving young students an introduction to river ecology.

Cathy Smillie for her expert help with fundraising.

Maria Silveria for donating a fine laptop computer.

Geoffrey George, Jennifer
Hardacker, Robert Fox, John Cooper
and members of the Film & Video
Students Association for donating
their excellent teaching at the Video
Production Workshop.

ESRI Conservation Support Program

for their donation of ArcGIS, a comprehensive suite of software and training to greatly enhance our GIS mapping capabilities.

Nicola's Books for donating the prize for our crossword puzzle (see page 6).

Scott Wade for creating a user-friendly map of the watershed and helping people learn in which subwatershed they live.

The **145 people** who searched 54 sites on the Huron and its streams for winter stoneflies during the Adopt-A-Stream Stonefly Search on January 21.

Marty Baldwin, Beverly Black, Dave and Sharon Brooks, Roberta Carr, Tim Hughes, John and Sue Lillie, Rosalie Meiland, Pat Merkel, Don Rottiers, Esther Rubin, Norma Jean Wade and Kari Walworth, who organized, prepared, directed and cleaned up after the Stonefly Search. We cannot do it without you.

Carrie Turner, Erin Trame and friends

for searching in a cold rain to find stoneflies at 2 sites of concern after the Stonefly event. They were successful! Mill Creek does have stonefly populations at Fletcher and Klinger Roads.

Dave Wilson for teaching several elementary school classes about the river and water issues with enthusiasm and talent.

Dave Brooks for continuing to be our problem solver and #1 Utility Man, helping us to make everything go smoothly.

Belarc, Inc. for donating the right to use their software to inventory our computer network.