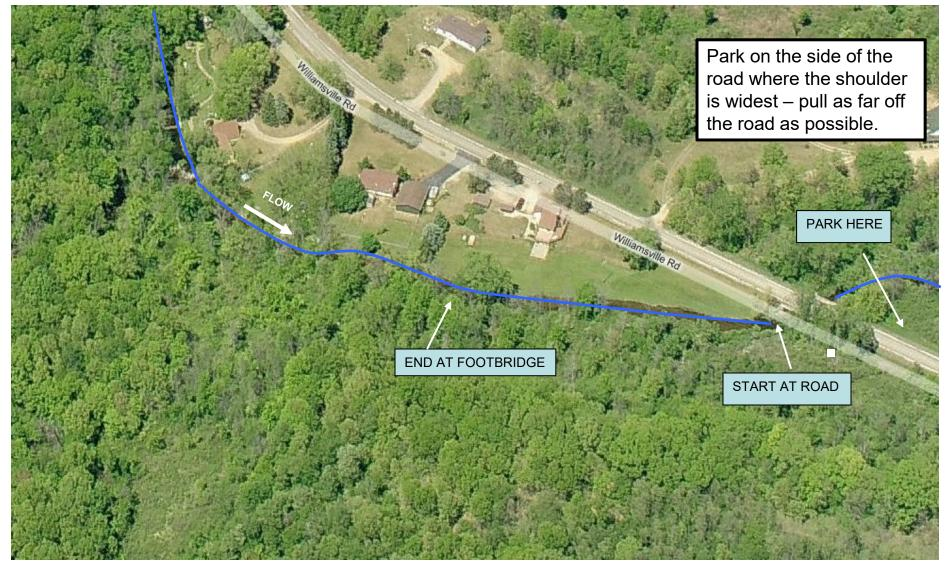


Portage Creek at Williamsville Road Site Map

Approx. Lat & Long: 42.4363 -84.0934



Huron River Watershed Council, 1100 N. Main Street, Ann Arbor, MI, 48104, (734) 769-5123 Last Updated: 09/24/20, Updates to this site map? Email klaramie@hrwc.org

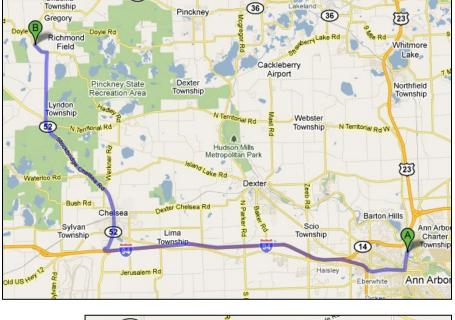


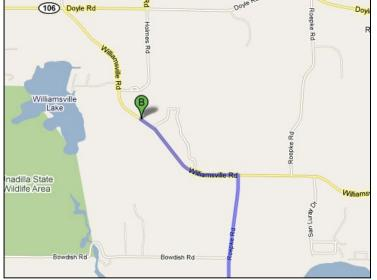
Portage Creek at Williamsville Road **Directions from the NEW Center**

Protecting the river since 1965

Start: 1100 N. Main Street, Ann Arbor, MI, 48105

1.	Head south on N Main St toward Depot St	0.8 mi
2.	Turn right at I-94 BUS N/W Huron St Continue to follow I-94 BUS N	1.8 mi
3.	Merge onto I-94 W via the ramp to Jackson	12.8 mi
4.	Take exit 159 for M-52 N toward Chelsea	0.3 mi
5.	Turn left at M-52 N/Chelsea Manchester Rd Continue to follow M-52 N	7.3 mi
6.	Turn right at Roepke Rd	3.4 mi
7.	Turn left at Williamsville Rd	0.7 mi





Nearing Destination